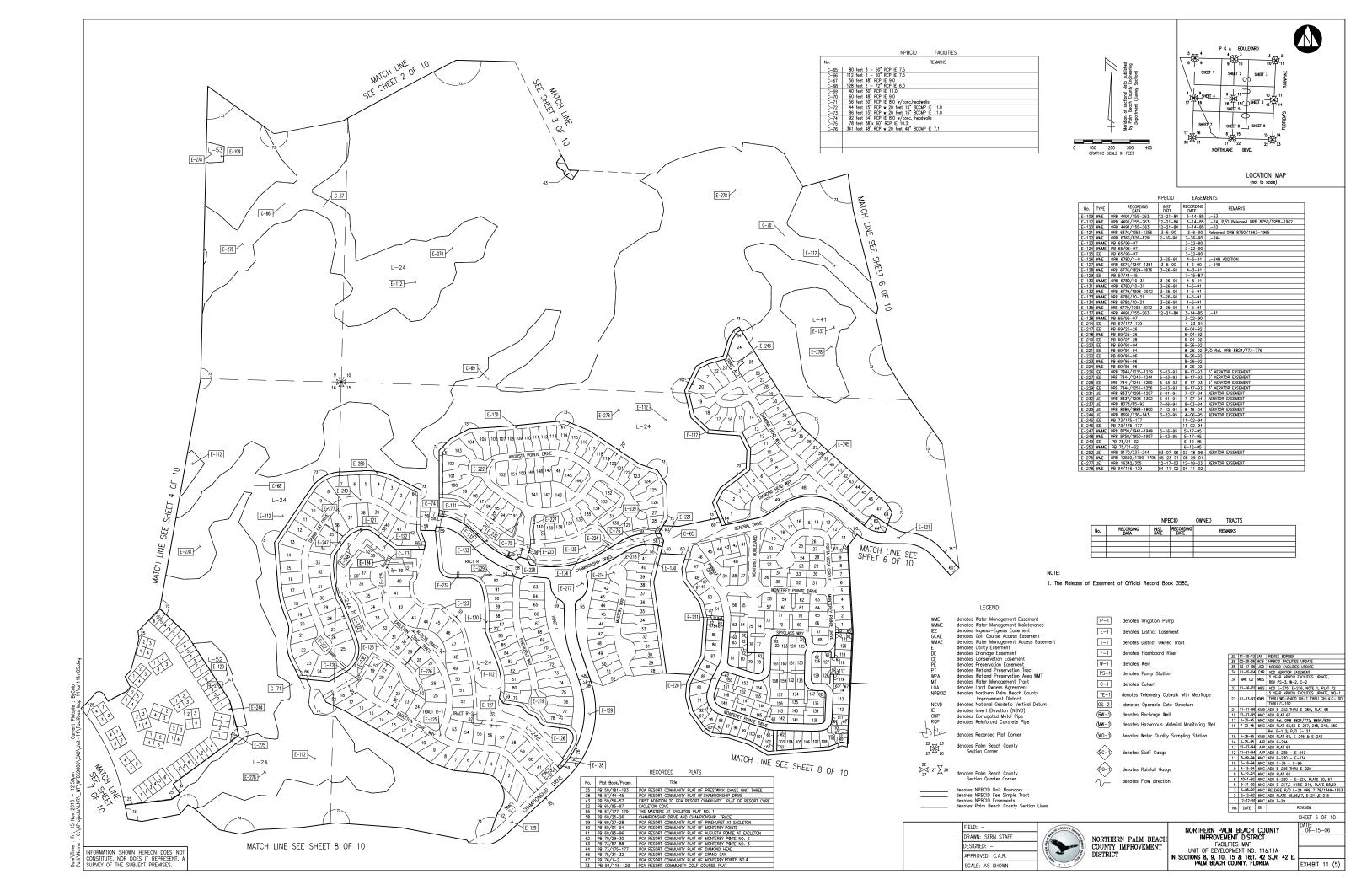
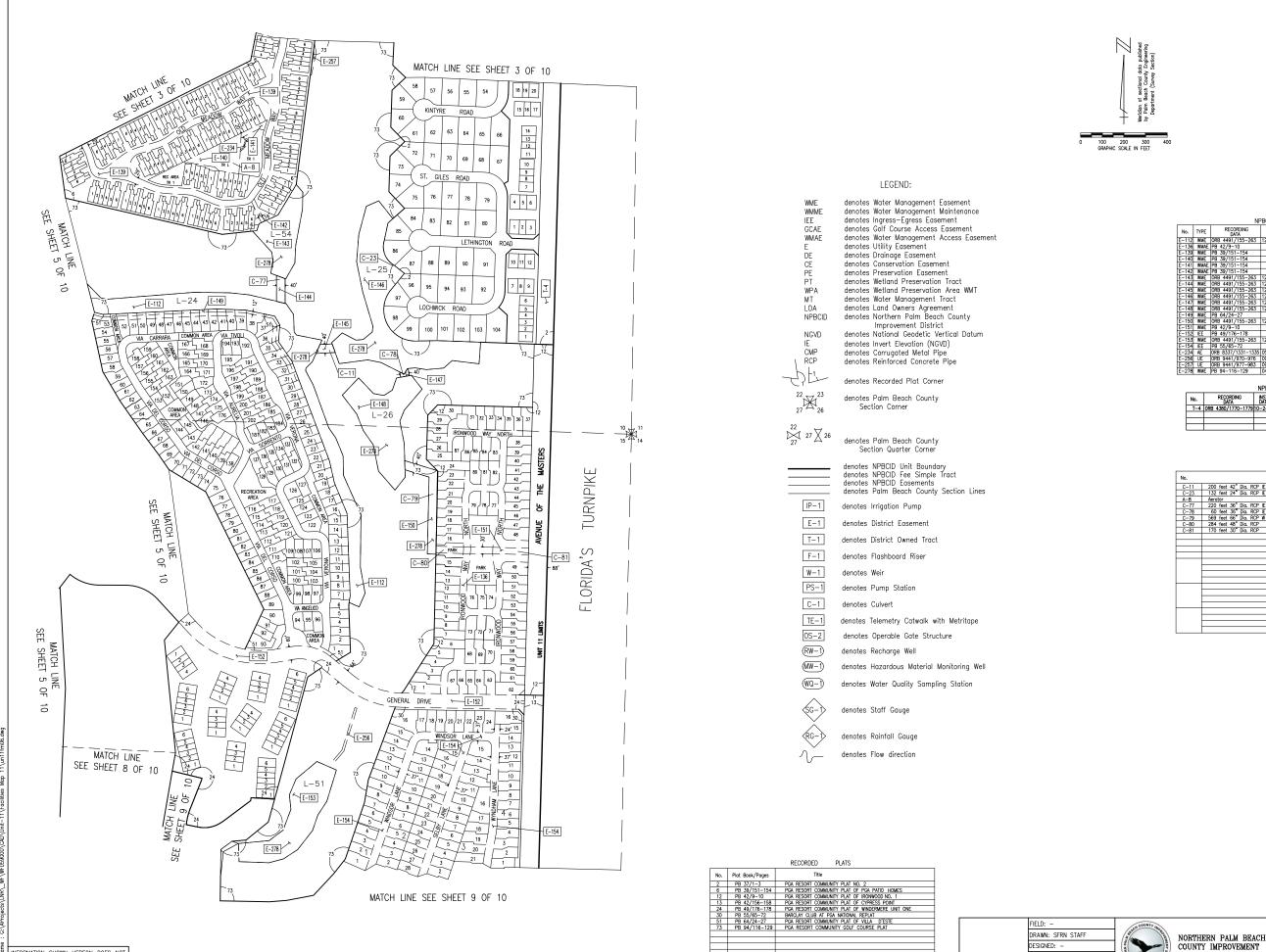


CONSTITUTE, NOR DOES IT REPRESENT, A SURVEY OF THE SUBJECT PREMISES.

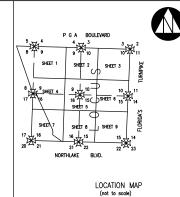
SCALE: AS SHOWN





INFORMATION SHOWN HEREON DOES NOT

CONSTITUTE, NOR DOES IT REPRESENT, SURVEY OF THE SUBJECT PREMISES.



NPBCID EASEMENTS						
No.	TYPE	RECORDING DATA	INST. DATE	RECORDING DATE	REMARKS	
E-112	WME	ORB 4491/155-263	12-21-84	3-14-85	L-24	
E-136	WMAE	PB 42/9-10		3-9-81		
E-139	WME	PB 39/151-154		4-16-80		
E-140	WME	PB 39/151-154		4-16-80	TRACT L	
E-141	WMAE			4-16-80		
E-142	WMAE	PB 39/151-154		4-16-80		
E-143	WME	ORB 4491/155-263	12-21-84		L-54	
E-144	WME	ORB 4491/155-263	12-21-84			
E-145	WME	ORB 4491/155-263	12-21-84	3-14-85		
E-146	WME	ORB 4491/155-263	12-21-84		L-25	
E-147	WME	ORB 4491/155-263	12-21-84			
E-148	WME	ORB 4491/155-263	12-21-84		L-26	
E-149	WME	PB 64/24-27		10-12-89		
E-150	WME	ORB 4491/155-263	12-21-84	3-14-85		
E-151	WME	PB 42/9-10		3-9-81		
E-152	IEE	PB 49/176-178		11-26-84		
E-153	WME	ORB 4491/155-263	12-21-84		L-51	
E-154	IEE	PB 55/65-72		12-19-86		
E-234	ΑE	ORB 8337/1331-1335	05-12-94	07-07-94	AERATOR EASEMENT	
E-256	UE	ORB 9441/970-976	09-10-96	09-16-96	AERATOR EASEMENT	
E-257	VE	ORB 9441/977-983	09-10-96	09-16-96	AERATOR EASEMENT	
E-278	WME	PB 94-116-129	04-11-02	04-11-02		

		NPBCID	OW	VNED	TRACTS	
No.	RECORDING DATA	INST. DATE	RECORDING DATE		REMARKS	
T-4	ORB 4380/1770-1779	10-24-84	10-25-84			

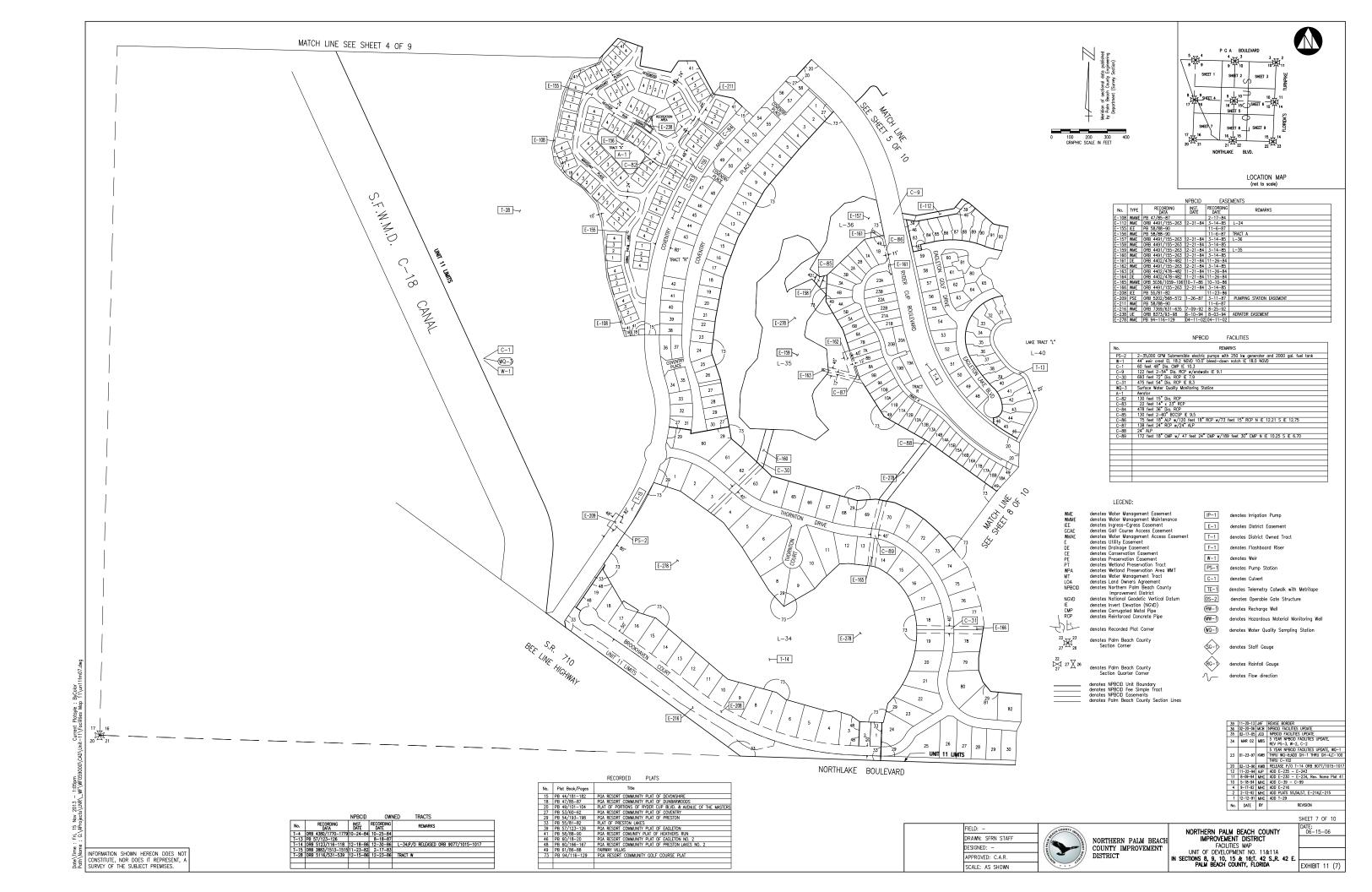
	NPBCII	D FACILITIES	
No.		REMARKS	
C-11	200 feet 42" Dia. RCP IE 11.0		
C-23	132 feet 24" Dia. RCP IE 11.3		
A-8	Aerator		
C-77	220 feet 36" Dia, RCP IE 11.0		
C-78	60 feet 36" Dia, RCP IE 11.0		
C-79	569 feet 66" Dia. RCP W IE 8.5		
C-80	284 feet 48" Dia. RCP		
C-81	170 feet 30" Dia. RCP		

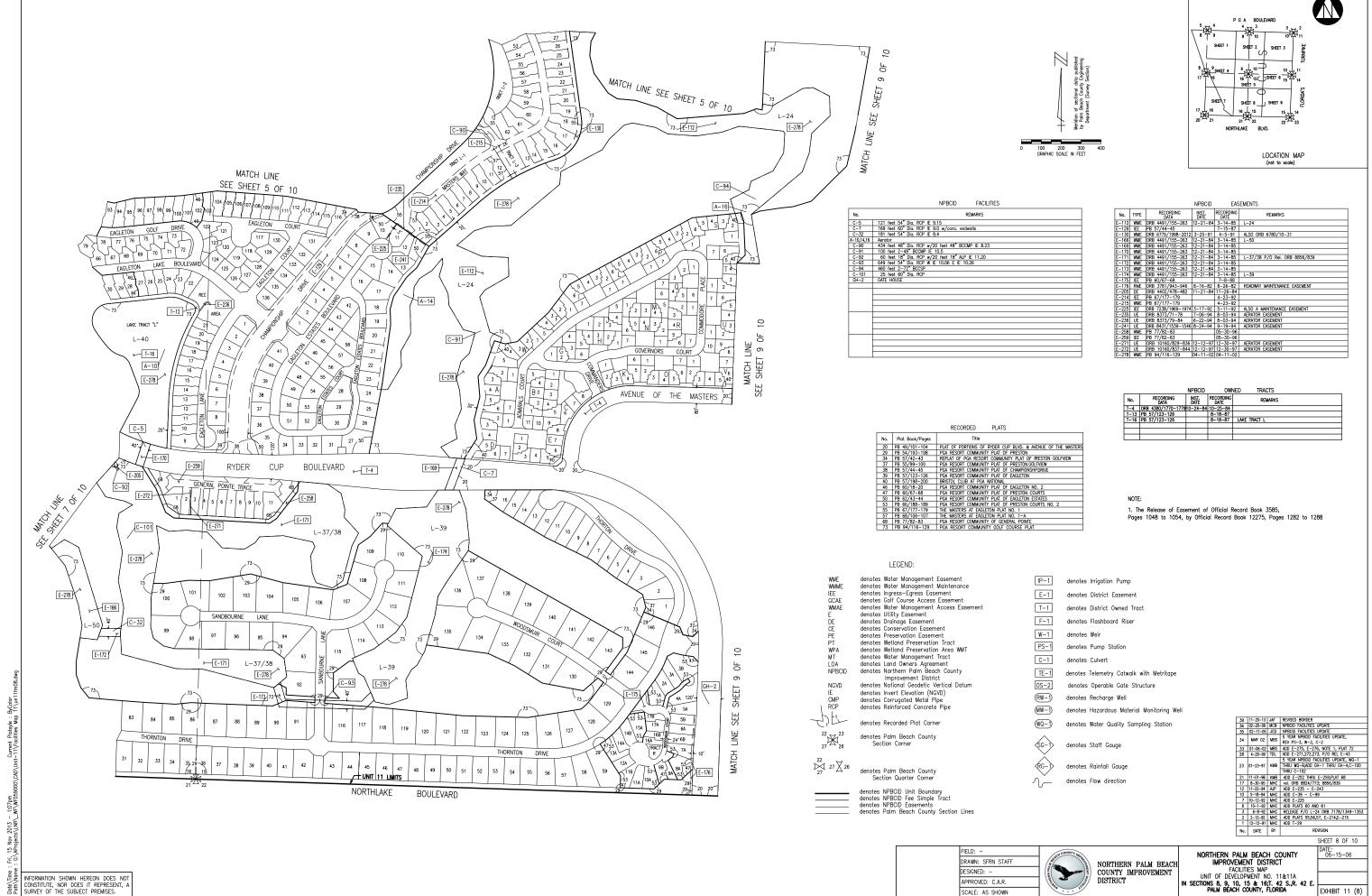
	39	111-20-13	JAF	KENIZE BUKDEK
	36	02-20-06	MCB	NPBCID FACILITIES UPDATE
	35	02-17-05	JCD	NPBCID FACILITIES UPDATE
	34	MAR 02	MBS	5 YEAR NPBCID FACILITIES UPDATE,
	37	MAR UZ		REV PS-3, W-2, C-2
	31	11-09-00	JTC	TRACT L-51 SHIFT
				5 YEAR NPBCID FACILITIES UPDATE, WQ-
	23	1-23-97	KMB	THRU WQ-6;ADD GH-1 THRU GH-4,C-1
				THRU C-102
	21	11-01-96	KMB	ADD E-252 THRU E-259, PLAT 68
	11	8-09-94	MHC	ADD E-230 - E-234
	10	5-18-94	MHC	ADD C-39 - C-99 Rev. C-11
	2	2-12-92	MHC	ADD PLATS 55,56,57, E-214,E-215
	1	12-12-91	MHC	ADD T-29
	No.	DATE	BY	REVISION
	,,,,,,	D		

APPROVED: C.A.R.

NORTHERN PALM BEACH COUNTY
IMPROVEMENT DISTRICT
FACILITES MAP
UNIT OF DEVELOPMENT NO. 11&11A
IN SECTIONS 8, 9, 10, 15 & 16;T. 42 S.,R. 42 E.
PALM BEACH COUNTY, FLORIDA

SHEET 6 OF 10





APPROVED: C.A.R.

EXHIBIT 11 (8)

INFORMATION SHOWN HEREON DOES NOT CONSTITUTE, NOR DOES IT REPRESENT, A

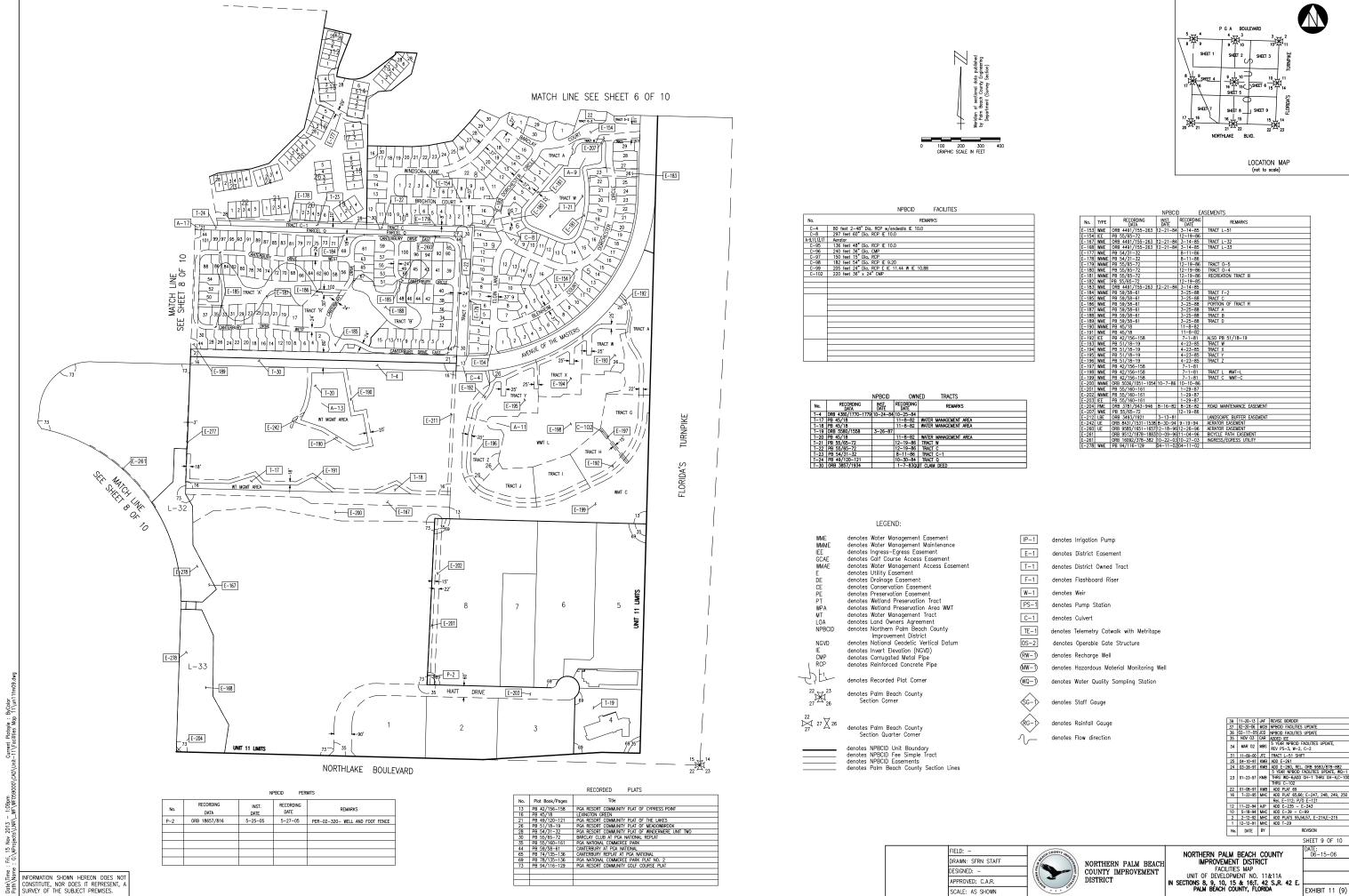


EXHIBIT 11 (9)

